

Safe roads, reliable journeys, informed travellers

M60 junction 8 to M62 junction 20 smart motorway Consultation document for statutory instrument



An executive agency of the Department for Transport

Topic of this consultation:	The implementation of variable mandatory speed limits (VMSL) between junctions 8 to 18 of the M60 motorway and junctions 18 to 20 of the M62 motorway.
Scope of this consultation:	We are keen to have your comments on the implementation of variable mandatory speed limits for the M60 J8 to M62 J20 smart motorway scheme. The scheme is between junctions 8 and 18 of the M60 and between junctions 18 and 20 of the M62 and we would like to know specifically how the proposal could affect your organisation or those you represent. It is important to note that this is not consultation on the actual policy of using variable mandatory speed limits or all lane running. Use of these traffic management features is already settled Government policy. We are therefore seeking views on the proposal set out below.
Geographical scope:	The proposed smart motorway scheme will enable proactive management of the M60 and M62 carriageways, including slip roads and motorway to motorway intersections between junctions 8 (the junction with the A6144 Carrington Spur road) of the M60 and J20 of the M62 (the interchange with the A627M motorway) on this major section of motorway.

General Information

То:	The consultation is aimed at any affected stakeholder groups or individuals.				
Body/bodies responsible for the consultation:	The Highways Agency.				
Duration:	The consultation will last for a period of 12 weeks commencing on 11 November 2013. The consultation will close on 3 February 2014. Please ensure responses arrive no later than that date.				
Enquiries:	Jacqui Allen Senior Project Manager Highways Agency Piccadilly Gate Store Street Manchester				

M1 2WD
.manchestersmartmotorways@highways.gsi.gov.uk

How to respond:	Please send your consultation response using the consultation response form at appendix A to:				
	Jacqui Allen Senior Project Manager Highways Agency Piccadilly Gate Store Street Manchester M1 2WD				
	Or alternatively you can respond to the consultation by emailing:				
	.manchestersmartmotorways@highways.gsi.gov.uk				
	When responding, please state whether you are responding as an individual or representing the views of an organisation. If responding on behalf of a larger organisation please make it clear who the organisation represents, and where applicable, how the views of members were gathered.				
Additional ways to become involved:	The Highways Agency website will include a copy of this consultation pack at the following website address: <u>http://www.highways.gov.uk/roads/road-projects/manchestersmartmotorways</u>				
After the consultation:	n: All responses received from consultees within the consultation period will be considered and responded to as necessary. Following the consultation a summary report will be made available on the Highways Agency website. The summary report will provide an analysis of responses received and the Highways Agency response.				
	Subject to the results of the consultation and statutory processes; we envisage that the smart motorway scheme will be operational by 2016/17.				

Compliance with the	consultation	with	the	Government's
Government's Consultation Principles:				

Background

Getting to this stage:	The M60 J8 to J12 and the M62 J18 to 20 managed motorway schemes (now known as smart motorway) were included in the review of motorway links identified in the "Advanced Motorway Signalling and Traffic Management Feasibility Study" (2008) as a potential priority for managed motorways. These schemes, along with the M60 J15 to 12 lane gain scheme was included in the programme of major strategic road schemes announced in October 2010 with an undertaking to commence construction before 2015.
	Following the SR10 announcement a study into the performance of the existing network was conducted to ensure that the proposals for the M60 J8-12, M60 J15-12 and M60 J18-20 addressed the issues that exist on the network. The outcome of the study concluded that the three individual schemes did not address all the key congestion seed points on this section of the road network and a review of the operational concept was required. Furthermore, adding significant capacity to the network could make the individual schemes undeliverable due to air quality effects.
	The review concluded that a corridor approach which included introducing a managed motorway operational regime to all links between M60 J8 and M62 J20 would address the key congestion points as well as offering an opportunity to improve on the benefits already identified. Introducing managed motorway on the corridor as a single scheme would also realise additional efficiencies.
	As such the M60 J8-12, M60 J15-12 and M60 J18-20 are now being progressed as the M60 J8 to M62 J20 smart motorway scheme. Ministerial approval for this single scheme approach was provided on 21 February 2013.

CONTENTS

Summary of the consultationi				
col	NTENTSiv			
Exe	cutive summary1			
1.	How are we conducting the consultation2			
1.1	What is this consultation about?			
1.2	Why do we need the variable mandatory speed limits?2			
1.3	Comments on the introduction of variable mandatory speed limits			
1.4	Sending your consultation response			
1.5	How we will act on your responses			
1.6	Further information4			
1.7	Government consultation principles			
2.	Legislative changes6			
2.1	Legislative changes for the implementation of variable mandatory speed limits			
3.	General Information on the M60 J8 to M62 J20 smart motorway scheme8			
3.1	Proposed extent of the M60 J8 to M62 J20 scheme variable mandatory speed limits8			
3.2	Key features			
3.3	Enforcement9			
4.	M60 J8 to M62 J20 smart motorway scheme with variable mandatory speed limits10			
4.1	What is a smart motorway?11			
4.2	Normal operation12			
4.3	Variable mandatory speed limits14			
4.4	Incident management			
5.	Appendices17			

APPENDICES

Appendix A – Consultation response form

Appendix B – List of consultees

Appendix C – Q&A for M60 J8 to M62 J20 smart motorway scheme

Executive summary

This consultation provides an opportunity for interested parties to comment on the proposal to introduce variable mandatory speed limits for the M60 J8 to M62 J20 smart motorway scheme on the M60 motorway between J8 to J18 and the M62 motorway between J18 and 20.

The M60 J8 to M62 J20 smart motorway scheme variable mandatory speed limits will, if approved, be set in response to the prevailing traffic conditions and will be clearly displayed on advanced motorway indicators signs above each lane of the main carriageway, mounted on overhead gantries, on verge mounted variable message signs and on post mounted advanced motorway indicators (where provided). Once in force, the Regulations will restrict driving at a speed exceeding that displayed on the signs. When no speed is displayed on the signs then the national speed limit will be in force.

We would welcome comments specifically on how the proposal could affect your organisation or those you represent.

Benefits of variable mandatory speed limits

The Highways Agency is committed to building upon the success of the existing managed motorway schemes (now smart motorways) which have been implemented on a number of busy motorway sections across the country. It is expected that the smart motorway scheme will:

- Increase motorway capacity and reduce congestion;
- Smooth traffic flows;
- Provide more reliable journey times;
- Increase and improve the quality of information for the driver.

1.1 WHAT IS THIS CONSULTATION ABOUT?

We are consulting on the proposed implementation of variable mandatory speed limits and the introduction of emergency refuge areas within the M60 J8 to M62 J20 smart motorway scheme.

1.2 WHY DO WE NEED THE VARIABLE MANDATORY SPEED LIMITS?

The M60 and M62 Manchester Outer Ring Road between M60 junction 8 and M62 junction 20 is part of the Trans-European Road Network and an integral part of the main east-west transport corridor in the North West, linking Merseyside and Greater Manchester with Yorkshire and Humberside;

This route is of the highest strategic importance, which serves both national and international traffic movements, including access to both Manchester and Liverpool airports.

The motorway carries a large volume of traffic with a diverse range of origins and destinations and fulfils two distinct roles, providing for national and interregional Trans-Pennine traffic using the M62 together with regional and subregional orbital traffic using the M60 around Greater Manchester.

The M60 J8 to M62 J20 smart motorway scheme is part of the Highways Agency's programme to add capacity to the existing strategic road network in order to support economic growth and maintain mobility. It is expected that the smart motorways scheme will:

- Increase motorway capacity and reduce congestion;
- Smooth traffic flows;
- Provide more reliable journey times;
- Increase and improve the quality of information for the driver.

The use of variable mandatory speed limits is an essential element in achieving the objectives above. Through the introduction of technology the aim is to make best use of the existing road space.

1.3 COMMENTS ON THE INTRODUCTION OF VARIABLE MANDATORY SPEED LIMITS

We would like to encourage any organisations, businesses or individuals affected by these proposals to make contact with us and communicate their views.

If you are responding on behalf of an organisation, it would be helpful if you could note this in your reply. Please also indicate the nature of the organisation, how many individuals' views are included in the response and ways in which these views were gathered.

A response form has been included in Appendix A and a list of the consultees is contained in Appendix B.

1.4 SENDING YOUR CONSULTATION RESPONSE

All responses should be sent in writing (email or by post) to the address below. Please let us have your comments by the 3 February 2014.

Jacqui Allen Senior Project Manager Highways Agency Piccadilly Gate Store Street Manchester M1 2WD

Email: manchestersmartmotorways@highways.gsi.gov.uk

1.5 HOW WE WILL ACT ON YOUR RESPONSES

After the consultation period, we will publish a 'response to consultation report', which will be published on the Highways Agency website.

Information provided in response to this consultation, including personal information, may be subject to publication or disclosure in accordance with the access to information regimes (these are primarily the Freedom of Information Act 2000 (FOIA), the Data Protection Act 1998 (DPA) and the Environmental Information Regulations 2004).

If you would like the information that you provide to be treated as confidential, please be aware that under the FOIA, there is a statutory Code of Practice with which public authorities must comply and which deals, amongst other things, with obligations of confidence.

In view of this it would be helpful if you could explain to us why you regard the information you have provided as confidential. If we receive a request for disclosure of the information we will take full account of your explanation, but we

cannot give an assurance that confidentiality can be maintained in all circumstances. An automatic confidentiality disclaimer generated by your IT system will not, of itself, be regarded as binding on the Highways Agency.

The Highways Agency will process your personal data in accordance with the DPA and in the majority of circumstances this will mean that your personal data will not be disclosed to third parties.

1.6 FURTHER INFORMATION

To receive further information on the <u>manchestersmartmotorways@highways.gsi.gov.uk</u> you can contact the project team in writing at:

Jacqui Allen Senior Project Manager Highways Agency Piccadilly Gate Store Street Manchester M1 2WD

manchestersmartmotorways@highways.gsi.gov.uk

Alternatively visit the Highways Agency website at:

http://www.highways.gov.uk/roads/road-projects/manchestersmartmotorways

1.7 GOVERNMENT CONSULTATION PRINCIPLES

We are conducting this consultation in accordance with the Government's consultation principles. The consultation criteria are listed below.

1) Subjects of consultation – The objectives of any consultation should be clear and will depend to a great extent on the type of issue and the stage in the policy-making process – from gathering new ideas to testing options.

2) Timing of consultation – Engagement should begin early in policy development when the policy is still under consideration and views can genuinely be taken into account.

3) Making information useful and accessible – Policy makers should think carefully about who needs to be consulted and ensure the consultation captures the full range of stakeholders affected. Information should be disseminated and presented in a way likely to be accessible and useful to the stakeholders with a substantial interest in the subject matter.

4) Transparency and feedback – The objectives of the consultation process should be clear. To avoid creating unrealistic expectations, any aspects of the proposal that have clearly been finalised and will not be subject to change should be clearly stated.

5) Practical considerations - Consultation exercises should not generally be launched during local or national election periods.

If you have reason to believe this consultation document does not comply with these consultation principles, please write to our consultation co-ordinator at the address below, setting out the areas where you believe this paper does not meet the criteria:

Ian Sweeting Highways Agency, The Cube, 199 Wharfside Street, Birmingham, B1 1RN

Or alternatively *ian.sweeting@highways.gsi.gov.uk*

Further information about the consultation principles can be located on the Cabinet Office website:

https://www.gov.uk/government/publications/consultation-principles-guidance

2. LEGISLATIVE CHANGES

2.1 LEGISLATIVE CHANGES FOR THE IMPLEMENTATION OF VARIABLE MANDATORY SPEED LIMITS

Subject to the outcome of this consultation, Regulations will need to be made under section 17(2) and (3) of the Road Traffic Regulation Act 1984 ('the 1984 Act') for the implementation of variable mandatory speed limits for the M60 J8 to M62 J20 smart motorway scheme and to enable amendments to be made to the Motorways Traffic (England and Wales) Regulations 1982 (S.I. 1982/1163) ("the 1982 Regulations") which govern the use of motorways. The proposed Regulations will restrict drivers from driving within the area of the smart motorway scheme at a speed exceeding that displayed on the speed limit signs, or the national speed limit where no other speed limit sign is displayed.

The relevant legislative power in the 1984 Act permits the making of Regulations that regulate the manner in which, and the conditions subject to which, motorways may be used by traffic authorised to use such motorways.

Within the M60 J8 to M62 J20 smart motorway scheme it will be an offence to use a motorway in contravention of Regulations applying to the scheme made under section 17(2) of the 1984 Act.

Drivers of vehicles that pass a speed limit sign indicating that a speed limit other than the national speed limit applies, should obey that sign until the vehicle passes another sign indicating either that a new speed limit or the national speed limit applies.

Where a speed limit changes less than ten seconds before a vehicle passes the sign, the Regulations allow a driver to proceed at a speed up to the maximum applicable before the change, and to continue to do so until the driver leaves the specified road, the national speed limit applies or until the next speed limit sign. The intention behind this 'ten second' rule is to protect the driver from being prosecuted if, on the approach to a speed limit sign; it changes to a lower speed. For example should a driver approach a speed limit sign and it changes from 60mph to 50mph and he/she is within ten seconds of passing that sign then the driver can legally continue beyond that sign at 60mph until a subsequent speed limit applies or until he/she leaves the specified road. If there was no ten second rule, the issue of safety arises, as the driver would be required to brake sharply in order to comply with the new lower speed limit.

Subject to the outcome of the consultation, the proposed Regulations when made will apply in relation to the M60 between junctions 8 and 18 and M62 junctions 18 and 20 and to the on-slip and off-slip roads between M60 junctions 8 and 18 and M62 junctions 18 and 20. The roads governed by the Regulations will be set out in the Regulations.

The proposed draft Regulations will not apply nationally – they will apply only to those parts of the motorway as specified in the Regulations (namely, the area between and including junctions 8 to 18 of the M60 motorway and between and including junctions 18 to 20 of the M62 motorway). As drafted, these Regulations would put in place the legislative framework required to operate the M60 J8 to M62 J20 smart motorway scheme.

3. GENERAL INFORMATION ON THE MANCHESTER MANAGED MOTORWAY M60 J8 TO M62 J20 SCHEME

3.1 PROPOSED EXTENT OF THE M60 J8 TO M62 J20 SMART MOTORWAY SCHEME VARIABLE MANDATORY SPEED LIMITS

A map showing the M60 J8 to M62 J20 smart motorway scheme is shown in Figure 3A, including the proposed coverage of the scheme. The precise configuration of the extent of the roads that are included within the scheme may be subject to variation. The M60 J8 to M62 J20 smart motorway scheme will include the motorway and slip roads between junctions 8 and 18 of the M60 and between junctions 18 and 20 of the M62.

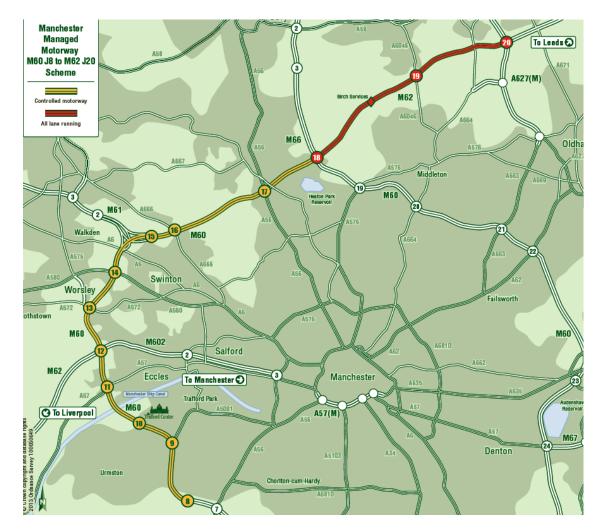


Figure 3A: M60 J8 to M62 J20 smart motorway scheme variable mandatory speed limits map

3.2 KEY FEATURES

Evaluation of the existing managed motorway schemes (now smart motorway) demonstrated that they are able to deliver clear benefits by providing:

- Improved journey time reliability through reduced congestion;
- A scheme at lower cost and with less environmental impact than conventional widening programmes.

The design features of the M60 J8 to M62 J20 smart motorway scheme include:

- Variable mandatory speed limits with an associated enforcement/compliance system;
- Driver information, including lane availability, generally provided at intervals not exceeding 1500m. Information will be provided through a mixture of signs and signals capable of displaying appropriate combinations of: mandatory speed limits; lane closure wicket signs; red Xs; pictograms; and text legends (see figures 4.2A to 4.4C below);
- A queue protection system and congestion management system;
- Comprehensive low light pan-tilt-zoom (PTZ) CCTV coverage;
- Refuge areas generally provided at maximum intervals of 2500m. A refuge area is defined as a place (or facility) where drivers can stop in an emergency and may include a motorway service area, a hard shoulder on an exit slip/link road or a bespoke facility, such as an emergency refuge area.
- Emergency roadside telephones (ERT) provided in all dedicated emergency refuge areas. Existing emergency roadside telephones elsewhere will be removed, apart from those within a junction where the existing hard shoulder is retained.

3.3 ENFORCEMENT

Obtaining an acceptable level of compliance with the variable mandatory speed limits (displayed on overhead gantries, verge mounted variable message signs and on post mounted advanced motorway indicators (where provided)) is key to the successful and safe operation the M60 J8 to M62 J20 smart motorway scheme. No new offences or sanctions will be introduced as a result of the proposed changes to legislation.

Enforcement of variable mandatory speed limits is planned to be carried out using a combination of gantry-mounted and verge mounted speed enforcement equipment, and traditional enforcement by the Police.

4. M60 J8 TO M62 J20 SMART MOTORWAY SCHEME WITH VARIABLE MANDATORY SPEED LIMITS

4.1 What is a smart motorway?

A smart motorway uses a range of innovative technology combined with new operating procedures to actively control traffic flow. Techniques such as varying the speed limits and making the hard shoulder available to traffic are features of smart motorways all designed to make journey times more reliable, improve traffic flow and reduce congestion.

What is a controlled motorway?

A controlled motorway uses variable mandatory speed limits to help the Highways Agency manage traffic flows at peak congestion times or following an incident. It is a component of smart motorways, which uses a range of innovative technology combined with new operating procedures to actively control traffic flow.

What is all-lane running?

All-lane running allows us to create additional capacity by allowing the hardshoulder to be converted to a permanent running lane. We are implementing 2 aspects of smart motorway around Manchester; controlled motorways on the M60 between junctions 8 & 18 and all lane running on the M62 between junctions 18 & 20.

Why is all-lane running not available for the full length of the scheme?

We looked extensively at the option to provide all-lane running on the M60 section between junctions 8 and 18. However, our environmental assessment concluded that creating this improvement would result in an increase in traffic using the motorway which would then have a detrimental affect on air quality. Poor air quality is a concern for the UK and across much of Europe, despite air being cleaner now than at any time since the industrial revolution.

There are UK and European standards designed to protect human health and sensitive ecological habitats which we cannot ignore; as a result we are unable to take this proposal of making the hard shoulder available to traffic on this section at this time. We are committed to delivering solutions to minimise the air quality impacts resulting from traffic using our network and are working to develop further solutions that will help improve this section of our network that comply with statutory air quality limits. To signify that the speed limit is mandatory and enforceable, the speed shown will have a red circle around it, as is the case with all other mandatory speed limit signs. The operational regimes to be implemented within the M60 J8 to M62 J20 smart motorway scheme are:

- Normal operation (no advanced motorway indicators or variable message signs on);
- Variable mandatory speed limits; and
- Incident Management

An overview of these operational regimes is provided in Sections 4.2, 4.3 and 4.4.

4.2 NORMAL OPERATION

During normal motorway operation the advanced motorway indicators and variable message signs will remain blank in respect of speed limits and the motorway will operate as shown in figures 4.2A, 4.2B, 4.2C and 4.2D below. Figures 4.2A and 4.2B illustrate the signs shown on the controlled motorway section between M60 J8 and J18. Figures 4.2C and 4.2D illustrate the signs shown on the smart motorway all lane running section between M62 J18 and J20. When there are no speed limits being displayed the national speed limit will apply.



Figure 4.2A: Illustrative M60 J8 to J18 controlled motorway section of the smart motorway scheme section operating in normal motorway conditions with blank advanced motorway indicators and blank gantry mounted variable message sign



Figure 4.2B: Illustrative M60 J8 to J18 controlled motorway section of the smart motorway scheme section operating in normal motorway conditions with a blank verge mounted variable message sign

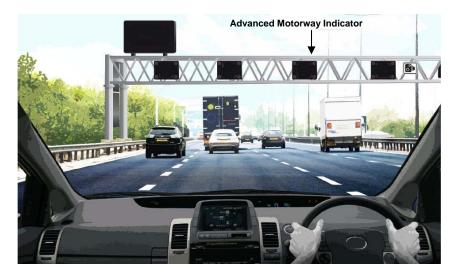


Figure 4.2C: Illustrative M62 J18 to J20 of the smart motorway all lane running section of the smart motorway scheme operating in normal motorway conditions with blank advanced motorway indicators and blank gantry mounted variable message sign



Figure 4.2D: Illustrative M62 J18 to J20 of the smart motorway all lane running section of the smart motorway scheme operating in normal motorway conditions with a blank verge mounted variable message sign

4.3 VARIABLE MANDATORY SPEED LIMITS

When variable mandatory speed limits are operational clear instructions will be given to drivers via speed limit signs. These will be displayed on post mounted advanced motorway indicator signals (where provided), via speed limit signs displayed on the advanced motorway indicator signals above the main carriageway and on the verge mounted variable message signs. This is illustrated in figures 4.3A, 4.3B, 4.3C and 4.3D below. The speed limit displayed will take account of prevailing traffic conditions and will be automatically calculated from sensors buried in the road surface or alternatively set by the Regional Control Centre. The variable message signs located on gantries or on the verge will provide further information for drivers.



Figure 4.3A Illustrative M60 J8 to 18 controlled motorway section of the smart motorway scheme operating with variable mandatory speed limits



Figure 4.3B Illustrative M60 J8 to 18 controlled motorway section of the smart motorway scheme operating with variable mandatory speed limits and information for road users




Figure 4.3C: Illustrative M62 J18 to J20 smart motorway scheme section operating with variable mandatory speed limits



Figure 4.3D: Illustrative M62 J18 to J20 smart motorway scheme section operating with variable mandatory speed limits and information for road users.

4.4 INCIDENT MANAGEMENT

During incident management the advanced motorway indicators and variable message signs can be set to protect the scene of an incident and assist the access of emergency services and other core responders.

On the advance motorway indicators speed limits and lane availability will be indicated through the use of variable mandatory speed limits and lane divert arrow signals (with flashing amber lanterns) and red X signals (with flashing red lanterns) as shown in figure 4.4A below.




Figure 4.4A: Red X (STOP) aspect with flashing red lanterns and a lane divert signal shown on an advanced motorway indicator over any lane

Appropriate supporting information will be displayed on the variable message signs to further encourage compliant driver behaviour. Modifications to the signal control software will enable a single variable message sign to display three simultaneous elements: in addition to the speed restriction, (as enabled through the Regulations), and supporting text legend, the sign will also be able to display either a warning pictogram (typically a 'red triangle') or lane closure 'wicket' aspect, as indicated in the examples below.



Figure 4.4B: Variable message sign displaying queue caution information with a reduced mandatory speed limit



Figure 4.4C: Variable message sign warning of a closed lane ahead due to an accident

5. APPENDICES

APPENDIX A – CONSULTATION RESPONSE FORM

CONSULTATION RESPONSE FORM

M60 J8 to M62 J20 smart motorway scheme

Please complete this pro-forma and send to the address below

Jacqui Allen Highways Agency M60 J8 to M62 J20 smart motorway scheme Major Projects - 9th Floor Piccadilly Gate Store Street Manchester M1 2WD

Or alternatively you can respond to the consultation by email:

manchestersmartmotorways@highways.gsi.gov.uk

PART 1 - Information about you

Completion of this section is optional but helps with our analysis of results. A note at the end of this form explains that we may be obliged to release this information if asked to do so.

Name		
Address		
Postcode		
Email		
Company Name or		
Organisation		
(if applicable)		
Please tick one box fr	om the list below that best describes you/ your company or	
organisation.		
	Small to medium enterprise (up to 50 employees)	
	Large company	
Representative organisation		
	Trade union	

	Interest group			
	Local Government			
	Central Government			
	Police			
	Member of the public			
	Other (please describe):			
•	If you are responding on behalf of an organisation or interest group, how many members do you have and how did you obtain the views of your members:			
If you would like your response or personal details to be treated confidentially please explain why:				

PART 2 - Your comments

 Do you consider that the proposal to introduce the smart motorway scheme on the M60 between junctions 8 and 18 and the M62 between junctions 18 and 20 will lead to an improvement in travelling conditions on this section of motorway? 	Yes 🗌	No 🗌
Please add any comments:		

If yes, please give your comments:

3. Are there any additional comments you would like to make about the proposal to introduce the smart motorway scheme on the M60 between junctions 8 and 18 and the M62 between junctions 18 and 20?	Yes 🗌	No 🗌
If yes, please give your comments:		

Note on disclosure of information

Information provided in response to this consultation, including personal information, may be subject to publication or disclosure in accordance with the access to information regimes (these are primarily the Freedom of Information Act 2000 (FOIA), the Data Protection Act 1998 (DPA) and the Environmental Information Regulations 2004).

If you want any information that you provide to be treated as confidential, please be aware that, under the FOIA, there is a statutory Code of Practice with which public authorities must comply and which deals, amongst other things, with obligations of confidence.

In view of this, it would be helpful if you could explain to us why you regard the information you have provided as confidential. If we receive a request for disclosure of the information we will take full account of your explanation, but we cannot give an assurance that confidentiality can be maintained in all circumstances. An automatic confidentiality disclaimer generated by your IT system will not, of itself, be regarded as binding on the Highways Agency.

The Highways Agency will process your personal data in accordance with the DPA and in the majority of circumstances this will mean that your personal data will not be disclosed to third parties.

APPENDIX B – LIST OF CONSULTEES

Government / Local Government Bodies	
President	Chief Executive
ADEPT	Salford City Council
County Hall	Civic Centre
Glenfield	Chorley Road
Leicester	Swinton
LE3 8ST	Salford
	M27 5AW
DE&S Secretariat	Chief Executive
Ministry of Defence	Driving Standards Agency
Maple 0a, #2043	Axis Building,
MOD Abbey Wood,	112 Upper Parliament Street
Bristol.	Nottingham
BS34 8JH	NG1 6LP
Chief Executive	Chief Executive
Local Government Association	Trafford MB Council
Local Government House	P.O. Box 96
Smith Square	Waterside House
London	Sale
SW1P 3HZ	Cheshire
	M33 7ZF
Chief Executive	Chief Executive
Oldham MB Council,	Tameside MB Council
Civic Centre	Council Offices
West Street	Wellington Road
Oldham	Ashton–U-Lyne
OL1 1UQ	OL6 6DL
Chairman	Chief Executive
The Crown Estate	TfGM
6 Bell's Brae	2 Piccadilly Place
Edinburgh	Manchester
EH4 3BJ	M1 3BG
Chief Executive	Chief Executive
Manchester City Council	Bury MB Council
Town Hall	Town Hall
Albert Square	Knowsley Street
Manchester	Bury
M60 2LA	BL0 0SW
Chief Executive	Chief Executive
Bolton MB Council	Rochdale MB Council
Town Hall	P.O Box 100
Victoria Square	Smith Street
Bolton	Rochdale
BL1 1RU	OL11 5DS

Objet Free sections	Circuit MD (Death date)
Chief Executive	Simon Danczuk MP (Rochdale)
Stockport MB Council	House of Commons
Town Hall	London
Edward Street	SW1A 0AA
Stockport	
Cheshire	
SK1 3XE	
Hazel Blears MP (Salford & Eccles)	Barbara Keeley MP (Worsley & Eccles
House of Commons	South)
London	House of Commons
SW1A 0AA	London
	SW1A 0AA
Kate Green MP (Stretford & Urmston)	John Leech MP (Manchester &
House of Commons	Withington)
London	House of Commons
SW1A 0AA	London
SVIAUAA	
Devil Consiste MD (M/sthese shows 0, 0, 1)	SW1A 0AA
Paul Goggins MP (Wythenshawe & Sale	Graham Brady MP (Altrincham & Sale
East)	West)
House of Commons	House of Commons
London	London
SW1A 0AA	SW1A 0AA
Ivan Lewis MP (Bury South)	David Nuttall MP (Bury North)
House of Commons	House of Commons
London	London
SW1A 0AA	SW1A 0AA
Jim Dobbin MP (Heywood & Middleton)	
House of Commons	
London	
SW1A 0AA	
Core Responders / Legal	
Chairman (Traffic Committee)	Director
ACPO	Ambulance Service Network
7th Floor	29 Bressenden Place
25 Victoria St	London
London SW1H 0EX	SW1E 5DD
Chief Constable	Central Council of Magistrates Courts
British Transport Police	Committee
Force HQ	185 Marylebone Road,
25 Camden Road	London
London NW1 9LN	NW1 5QB
The President	The Honorary Secretary
Chief Fire Officers Association	District Courts Association
9-11 Pebble Close	P.O. Box 14
	Civic Centre
Amington	
Tamworth	Motherwell ML1 1TW
Staffordshire B77 4RD	

Operations Manager and Chair	Executive Director
GM Casualty Reduction Partnership	Magistrates' Association
Salisbury House	Fitzroy Square
Granby Row	London
Manchester	W1P 6DD
M1 7AH	
Chief Constable	The Chairman
Ministry of Defence Police	Police Federation
5th Floor, Zone A	Federation House
Main Building	Highbury Drive
Whitehall	Leatherhead
London	Surrey
SW1A 2HB	KT22 7UY
The President	Regimental Secretary
Police Superintendents Association of	RHQ RMP
England and Wales	Defence Police College Policing and
67a Reading Road	Guarding
Pangbourne	Postal Point 38
Berkshire	Southwick Park
RG8 7JD	Fareham Hants
	PO17 6EJ
Chief Fire Officer	Chief Executive
GM Fire and Rescue Service	VOSA
146 Bolton Road	Berkeley House
Swinton	Croydon Street
Manchester	Bristol
M27 8US	BS5 0DA
Chief Constable	Chief Executive
Greater Manchester Police	VOSA
GMP Headquarters	Chadderton GVTS
Central Park	Broadway Business Park
Northampton Road	-
Manchester	Broadgate Oldham
Manchester M40 5BP	Oldham OL9 9XA
Chief Executive	
North West Ambulance Service NHS Trust	
Regional Headquarters	
Ladybridge Hall	
Chorley New Road Bolton	
BL1 5DD	
Statutory Undertakers	

Chief Executive	Chief Executive
Chief Executive	Chief Executive
National Grid Electricity	Shell (NOP) Pipelines
Transmission (Overhead Line)	Land & Wayleaves Dept
Plant Protection	5-7 Alexandra Road
Block 1: Floor 2	Hemel Hempstead
Brick Kiln Street	Hertfordshire
Hinckley Leicestershire	HP2 5BS
LE10 ONA	
Chief Executive	Chief Executive
Fisher German LLP	Geo Networks
Mainline Pipelines Limited	Fisher German Chartered Surveyors
PO Box 9856	PO Box 9198
Ashby de la Zouch	Ashby de la Zouch
•	•
LE65 9BZ	LE65 9BU
Chief Executive	Chief Executive
Plant Protection	Colt Technology Services
National Grid	Beaufort House
Block 1, First Floor	15 St Botolph Street
Brick Kiln Street	London
Hinckley	EC34 7QN
LE10 ONA	
Chief Executive	Chief Executive
Easynet	Fujitsu Telecommunications Europe
5 Thomas More Square	Solihull Parkway
London	Birmingham Business Park
E1W 1YW	Birmingham
	B37 7YU
Chief Executive	Chief Executive
KPN International	
	National Plant Enquiries Team
4 th Floor Regina House	Virgin Media
1 Queen Street	Communications House
London	Scimitar Park
EC4N 1SW	Courtauld Road
	Basildon
	Essex
	SS13 1ND
Chief Executive	Arqiva
Instalcom Limited	Crawley Court
Manor Way	Winchester
Borehamwood	SO21 2QA
WD6 1QH	
Environmental Organisations	
Chief Executive	Chief Executive
Campaign to Protect Rural England	English Heritage
National Office	Canada House
5-11 Lavington Street	3 Chepstow Street

London	Manchester
SE1 0NZ	M1 5FW
Chief Executive	Chief Executive
Campaign to Protect Rural England	Environmental Agency
P.O. Box 805	Richard Fairclough House
Lancaster	Knutsford Road
LA1 9EB	Warrington
	Cheshire
	WA4 1HT
The Chair	Chief Executive
Friends of the Earth	Natural England
26-28 Underwood Street	Electra Way
London	Crewe Business Park
N1 7JQ	Crewe
	Cheshire CW1 6CJ
Waterway manager	
North West Waterways	
Canal & River Trust	
Navigation Road	
Northwich	
Cheshire	
CW8 1BH	
Road User / Safety Organisations	
Road User / Safety Organisations The Chairman	The Chairman
Road User / Safety Organisations The Chairman AIRSO	Association of British Drivers
Road User / Safety Organisations The Chairman AIRSO 68 The Boulevard	Association of British Drivers PO Box 2228
Road User / Safety Organisations The Chairman AIRSO 68 The Boulevard Worthing	Association of British Drivers PO Box 2228 Kenley
Road User / Safety Organisations The Chairman AIRSO 68 The Boulevard	Association of British Drivers PO Box 2228 Kenley Surrey
Road User / Safety Organisations The Chairman AIRSO 68 The Boulevard Worthing BN13 1LA	Association of British Drivers PO Box 2228 Kenley Surrey CR8 5ZT
Road User / Safety OrganisationsThe ChairmanAIRSO68 The BoulevardWorthingBN13 1LAChief Executive	Association of British Drivers PO Box 2228 Kenley Surrey CR8 5ZT The Chairman
Road User / Safety OrganisationsThe ChairmanAIRSO68 The BoulevardWorthingBN13 1LAChief ExecutiveBRAKE	Association of British Drivers PO Box 2228 Kenley Surrey CR8 5ZT The Chairman British Motorcycle Federation
Road User / Safety OrganisationsThe ChairmanAIRSO68 The BoulevardWorthingBN13 1LAChief ExecutiveBRAKEPO Box 548	Association of British Drivers PO Box 2228 Kenley Surrey CR8 5ZT The Chairman British Motorcycle Federation 3 Oswin Road
Road User / Safety OrganisationsThe ChairmanAIRSO68 The BoulevardWorthingBN13 1LAChief ExecutiveBRAKE	Association of British Drivers PO Box 2228 Kenley Surrey CR8 5ZT The Chairman British Motorcycle Federation
Road User / Safety Organisations The Chairman AIRSO 68 The Boulevard Worthing BN13 1LA Chief Executive BRAKE PO Box 548 Huddersfield	Association of British Drivers PO Box 2228 Kenley Surrey CR8 5ZT The Chairman British Motorcycle Federation 3 Oswin Road Brailsford Industrial Estate
Road User / Safety Organisations The Chairman AIRSO 68 The Boulevard Worthing BN13 1LA Chief Executive BRAKE PO Box 548 Huddersfield	Association of British Drivers PO Box 2228 Kenley Surrey CR8 5ZT The Chairman British Motorcycle Federation 3 Oswin Road Brailsford Industrial Estate Braunstone
Road User / Safety OrganisationsThe ChairmanAIRSO68 The BoulevardWorthingBN13 1LAChief ExecutiveBRAKEPO Box 548HuddersfieldHD1 2XZChief Executive	Association of British Drivers PO Box 2228 Kenley Surrey CR8 5ZT The Chairman British Motorcycle Federation 3 Oswin Road Brailsford Industrial Estate Braunstone Leicester
Road User / Safety OrganisationsThe ChairmanAIRSO68 The BoulevardWorthingBN13 1LAChief ExecutiveBRAKEPO Box 548HuddersfieldHD1 2XZChief ExecutiveCampaign for Better Transport	Association of British Drivers PO Box 2228 Kenley Surrey CR8 5ZT The Chairman British Motorcycle Federation 3 Oswin Road Brailsford Industrial Estate Braunstone Leicester LE3 1HR Defensive Driver Training Limited Tudor House
Road User / Safety OrganisationsThe ChairmanAIRSO68 The BoulevardWorthingBN13 1LAChief ExecutiveBRAKEPO Box 548HuddersfieldHD1 2XZChief ExecutiveCampaign for Better Transport16 Waterside	Association of British Drivers PO Box 2228 Kenley Surrey CR8 5ZT The Chairman British Motorcycle Federation 3 Oswin Road Brailsford Industrial Estate Braunstone Leicester LE3 1HR Defensive Driver Training Limited Tudor House 2 Worcester Street
Road User / Safety OrganisationsThe ChairmanAIRSO68 The BoulevardWorthingBN13 1LAChief ExecutiveBRAKEPO Box 548HuddersfieldHD1 2XZChief ExecutiveCampaign for Better Transport16 Waterside44-48 Wharf Road	Association of British Drivers PO Box 2228 Kenley Surrey CR8 5ZT The Chairman British Motorcycle Federation 3 Oswin Road Brailsford Industrial Estate Braunstone Leicester LE3 1HR Defensive Driver Training Limited Tudor House 2 Worcester Street Stourbridge
Road User / Safety Organisations The Chairman AIRSO 68 The Boulevard Worthing BN13 1LA BN13 1LA Chief Executive BRAKE PO Box 548 Huddersfield HD1 2XZ Chief Executive Campaign for Better Transport 16 Waterside 44-48 Wharf Road London London	Association of British Drivers PO Box 2228 Kenley Surrey CR8 5ZT The Chairman British Motorcycle Federation 3 Oswin Road Brailsford Industrial Estate Braunstone Leicester LE3 1HR Defensive Driver Training Limited Tudor House 2 Worcester Street Stourbridge West Midlands
Road User / Safety OrganisationsThe ChairmanAIRSO68 The BoulevardWorthingBN13 1LAChief ExecutiveBRAKEPO Box 548HuddersfieldHD1 2XZChief ExecutiveCampaign for Better Transport16 Waterside44-48 Wharf RoadLondonN1 7UX	Association of British Drivers PO Box 2228 Kenley Surrey CR8 5ZT The Chairman British Motorcycle Federation 3 Oswin Road Brailsford Industrial Estate Braunstone Leicester LE3 1HR Defensive Driver Training Limited Tudor House 2 Worcester Street Stourbridge West Midlands DY8 1AN
Road User / Safety OrganisationsThe ChairmanAIRSO68 The BoulevardWorthingBN13 1LAChief ExecutiveBRAKEPO Box 548HuddersfieldHD1 2XZChief ExecutiveCampaign for Better Transport16 Waterside44-48 Wharf RoadLondonN1 7UXThe Chair	Association of British Drivers PO Box 2228 Kenley Surrey CR8 5ZT The Chairman British Motorcycle Federation 3 Oswin Road Brailsford Industrial Estate Braunstone Leicester LE3 1HR Defensive Driver Training Limited Tudor House 2 Worcester Street Stourbridge West Midlands DY8 1AN Chief Executive
Road User / Safety OrganisationsThe ChairmanAIRSO68 The BoulevardWorthingBN13 1LAChief ExecutiveBRAKEPO Box 548HuddersfieldHD1 2XZChief ExecutiveCampaign for Better Transport16 Waterside44-48 Wharf RoadLondonN1 7UXThe ChairDisabled Persons Transport Advisory	Association of British Drivers PO Box 2228 Kenley Surrey CR8 5ZT The Chairman British Motorcycle Federation 3 Oswin Road Brailsford Industrial Estate Braunstone Leicester LE3 1HR Defensive Driver Training Limited Tudor House 2 Worcester Street Stourbridge West Midlands DY8 1AN Chief Executive Disabled Motoring UK
Road User / Safety OrganisationsThe ChairmanAIRSO68 The BoulevardWorthingBN13 1LAChief ExecutiveBRAKEPO Box 548HuddersfieldHD1 2XZChief ExecutiveCampaign for Better Transport16 Waterside44-48 Wharf RoadLondonN1 7UXThe Chair	Association of British Drivers PO Box 2228 Kenley Surrey CR8 5ZT The Chairman British Motorcycle Federation 3 Oswin Road Brailsford Industrial Estate Braunstone Leicester LE3 1HR Defensive Driver Training Limited Tudor House 2 Worcester Street Stourbridge West Midlands DY8 1AN Chief Executive

33 Horseferry Road	Norwich
London	NR16 1EX
SW1P 4DR	
Chief Executive	Chief Executive
Health and Safety Executive	Freight Transport Association
Rose Court,	Hermes House
2 Southwark Bridge	St John's Road
London	Tunbridge Wells
SE1 9HS	Kent
	TN4 9UZ
The Chairman	The Chairman
Institute of Road Safety Officers	NHS Estates
IRSO Head Office	
12 Haddon Close	Gateway House
	Piccadilly South Manchester
Wellingborough	Manchester M60 7LP
Northamptonshire NN8 5ZB	
The Chair	The Chairman
Motorcycle Industry Trainers Association	Motorcycle Action Group
1 Rye Hill Office Park	Central Office
Birmingham Road	P.O. Box 750
Allesley	Warwick
Coventry	CV34 9FU
CV5 9AB	The Chairman
Chief Executive	The Chairman
National Express Group PLC	PACTS
National Express House	Office F18
Mill Lane	The Media Centre
Digbeth	7 Northumberland Street
Birmingham	Huddersfield
B5 6DD	HD1 1RL
The Chairman	The Chairman
RAC Foundation	Road Haulage Association
89-91 Pall Mall	Framptons Transport Services Ltd
London	Crown Trading Estate
SW1Y 5HS	Shepton Mallet, Somerset
	BA4 5QQ
The Chairman	The British School of Motoring
Royal Society for the Protection of Accidents	Fanum House
RoSPA House	Basing View
28 Calthorpe Road	Basingstoke
Edgbaston	Hampshire
Birmingham	RG21 4EA
B15 1RP	
Vehicle Recovery Operators	
Chief Executive	Managing Director
Association of Vehicle Recovery Operators	Britannia Rescue

AVRO House	Freepost RSJA-XLCX-BLCE
1 Bath Street	Folly Hall Mills
Rugby	St Thomas Road
CV21 3JF	Huddersfield
0721 331	HD1 3LT
Network Operations Manger	Chief Executive
Green Flag	Institute of Vehicle Recovery Operators
Green Flag House	Top Floor
Cote Lane	Bignell House
Pudsey	Horton Road
Leeds	
	West Drayton
LS28 5GF	Middlesex
	UB7 8EJ
Operations Director	The Director
Mondial Assistance	National Tyre Distributors Association
Mondial House	8 Temple Square
102 George Street	Aylesbury
Croydon	Buckinghamshire
Surrey	HP20 2QH
CR9 1AJ	
Operations Manager	The President
RAC Motoring Services	Road Rescue Recovery Association
RAC House	Hubberts Bridge Rd
Brockhurst Crescent	Kirton Holme
Walsall	Boston
WS5 4QZ	Lincolnshire
	PE20 1TW
Road Operations Director	
The Automobile Association Ltd	
Fanum House	
Basing view	
-	
Basingstoke	
Hampshire	
RG21 4EA	
Business Organisations	
The Chairman	Executive Director
Association of British Insurers	Greater Manchester Chamber of
51 Gresham Street	Commerce
London	56 Oxford Street
EC2V 7HQ	Manchester
	M60 7HJ
Chief Executive	Regional Director
British Insurance Brokers' Association	CBI North Western
8th Floor	Emerson House
John Stow House	Albert Street
18 Bevis Marks	Eccles
London	Manchester

EC3A 7JB	M30 0BG
Chief Executive	Chief Executive
The Chartered Institution of Highways and	English Tourist Board
Transportation	Visit England
119 Britannia Walk	1 Palace Street
London	London
N1 7JE	SW1E 5HX
The President	Chief Executive
Institution of Civil Engineers	Ordnance Survey
One Great George Street	Adanac Drive
Westminster	Southampton
London	Hants
SW1P 3AA	SO16 0AS
Chief Executive	Chief Executive
The Trafford Centre	The Chartered Institute of Logistics and
Management Suite	Transport
Trafford Centre	Earlstrees Court
Manchester	Earlstrees Road
M17 8AA	Corby, Northants
	NN17 4AX
General Secretary	Chief Executive
Trade Union Congress	Paragon Business Park
Congress House	Chorley New Road
Great Russell Street	Horwich
London	Bolton
WC1B 3LS	Lancashire
	BL6 6HG
Chief Executive	Manchester United Football Club
Peel Land & Property	Matt Busby Way
RE:Calder Park Wakefield	Old Trafford
The Peel Dome	Manchester
The Trafford Centre	
Manchester M17 8PL	Manchastar International Airport
Salford City Stadium	Manchester International Airport
1 Stadium Way Eccles	2 nd Floor Olympic House Manchester
Manchester	M90 1QX
Manchester M30 7LJ	
Birch Services MSA (Moto –Head Office)	Birch Services MSA (Moto)
PO Box 218	Birch MSA
Toddington	Heywood
Bedfordshire	Lancashire
LU5 6QG	OL10 2HQ
Media Organisations	
Editor-in-Chief	Editor-in-Chief
Manchester Evening News	BBC Media City UK
Mitchell Henry House	Salford
	Gailord

Hollinwood Avenue	M50 2HQ
Chadderton	
Oldham	
OL9 8EF	
Editor-in-Chief	Editor-in-Chief
Bury Times	Oldham Chronicle
The Wellsprings	172 Union Street
Civic Centre	Oldham
	Lancashire
Victoria Square	
Bolton	OL1 1EQ
BL1 1AR	
Editor-in-Chief	
Rochdale Observer	
Observer Buildings	
82-86 Drake Street	
Rochdale	
OL16 1PH	
Transport Organisations	
Chief Executive	Chief Executive
Network Rail	British International Freight Association
Kings Place	Redfern House
90 York Way	Browells Lane
London	Feltham
N1 9AG	Middlesex
	TW13 7EP
The Chairman	Chief Executive
Institute of Advanced Motorists	Freight Transport Association
IAM House	Hermes House
510 Chiswick High Road	2 Manor Road
London	Horsforth
W4 5RG	Leeds LS18 4DX
Area Manager	
Road Haulage Association	
Roadway House,	
Little Wood Drive,	
West 26 Industrial Estate,	
Cleckheaton,	
BD19 4TQ,	

APPENDIX C – Q&A FOR M60 J8 to M62 J20 smart motorway scheme

Q. What is happening?

A. The M60 and M62 Manchester Outer Ring Road between M60 junction 8 and M62 junction 20 is part of the Trans-European Road Network and an integral part of the main east-west transport corridor in the North West, linking Merseyside and Greater Manchester with Yorkshire and Humberside.

The motorway carries a large volume of traffic with a diverse range of origins and destinations and fulfils two distinct roles, providing for national and inter-regional Trans-Pennine traffic using the M62 together with regional and sub-regional orbital traffic using the M60 around Greater Manchester.

The whole length of the M60 and M62 between junctions 8 and 20 is now under considerable stress and the close spacing of junctions combined with the large volume of traffic using the motorway for short distances results in a considerable amount of lane changing, often causing significant disruption to traffic flow.

The M60 between junction 8 and M62 J20 is congested during the weekday morning and evening peak hours and also at other times when traffic flows are heavy. The average two-way daily traffic flow on the scheme M60 section averages 180,000 vehicles, which is over 44% higher than the congestion reference flow (CRF) of around 90,000 vehicles per day. The CRF represents the daily flow level at which a road is likely to be congested during weekday peak hours.

Q. Why is the Highways Agency consulting?

A. This consultation will provide an opportunity for interested parties and individuals to comment on the legislative changes required to allow for the implementation of variable mandatory speed limits and introduction of the concept of the emergency refuge area within a smart motorway scheme on this section of the M60 and M62.

Q. Who can respond to this?

A. This consultation is available for anyone to respond to, including organisations that would be affected by the implementation of variable mandatory speed limits. The consultation is aimed at any affected stakeholder groups.

Q. Is the introduction of variable mandatory speed limits likely to be effective?

The introduction of variable mandatory speed limits on sections of the M6 and M42 round Birmingham have shown a reduction in congestion and collisions and improved traffic flows resulting in more reliable journey times. Evidence also supports the safe

operation of the hard shoulder as a traffic lane. A three-year safety report into the M42 Managed Motorway scheme showed that traffic collisions have reduced.

Experience from these schemes suggests that there is scope to further reduce both the capital and operating costs, whilst continuing to meet congestion reduction objectives and without compromising overall safety for road users and those who work on the road.

Q. Why have a variable speed limit? Why not have a fixed speed limit?

A. By varying the mandatory speed limit the Highways Agency can manage the flow of traffic more effectively. The speed limits displayed on the motorway will take account of prevailing traffic conditions with the aim of ensuring the smooth flow of traffic. Variable speed limits are a key feature of managed motorways - which is about modernising the operation of our motorways and finding the best solution for different parts of the network.

Q. How does it work?

A. The variable mandatory speed limits and messages shown on the variable message signs are automatically displayed in response to the level of congestion or traffic queues. Sensors in the road surface detect the speed, volume and flow of traffic which then calculate the optimum speed to keep traffic moving, reducing the level of 'stop-start' traffic which leads to congestion. Drivers see the current speed limit displayed on electronic signals on the overhead gantries and variable message signs located in the verge. The speed limits can also be set by control room operators if required.

Q. When are the variable speed limits likely to become mandatory?

A. We are hoping to implement the variable mandatory speed limits in 2016/17.

Q. So what is the point of the consultation?

A. The Highways Agency is committed to effective consultation and complies with the Government's consultation principles. Effective consultation with affected stakeholders brings to light valuable information which we are able to use to design effective solutions and mitigate any concerns.

Following the consultation period, responses will be issued where appropriate and a summary report compiled which will provide an analysis of the responses and provide justification for the selected option.

Enforcement Q&A

Q: Are variable mandatory speed limits linked to enforcement cameras?

A: Yes, and as the variable mandatory speed limits change, the enforcement cameras will be automatically adjusted to suit the currently signalled limits.

Q: How are you going to enforce the speed limits?

A: The speed limits are enforced by the Police.

There are cameras on the gantries and variable message signs for use in enforcement. As per the Highway Code, any sign in a red circle is mandatory so the speed limits are legally enforceable.

Q: How will the speed limits be enforced during normal motorway conditions?

A: Enforcement is a matter for the police, who will continue to enforce the national speed limits, as on all roads including motorways.

Q: What happens if I travel past a signal/speed limit when it changes?

A: When the cameras are in operation there is a built in time delay from the switching of the signal/speed limit to when the cameras will actually enforce – once mandatory. When there is a change in the speed limit displayed on the speed limit sign and if the vehicle had passed that sign ten seconds earlier, then the speed limit applicable to the driver of the vehicle will be the speed limit displayed on that sign prior to it changing.

If you need help using this or any other Highways Agency information, please call **0300 123 5000** and we will assist you.

© Crown copyright 2013

You may re-use this information (not including logos) free of charge in any format or medium, under the terms of the Open Government Licence. To view this licence: visit www.nationalarchives.gov.uk/doc/open-government-licence/ write to the Information Policy Team, The National Archives, Kew, London TW9 4DU or email psl@nationalarchives.gsi.gov.uk

This document is also available on our website at www.highways.gov.uk

If you have any enquiries about this publication email ha_info@highways.gsi.gov.uk or call 0300 123 5000* Please quote the Highways Agency publications code PR103/13

Highways Agency media services Manchester. Job number N130440

*Calls to 03 numbers cost no more than a national rate call to an 01 or 02 number and must count towards any inclusive minutes in the same way as 01 and 02 calls. These rules apply to calls from any type of line including mobile, BT, other fixed line or pay¬phone. Calls may be recorded or monitored.

Printed on paper from well-managed forests and other controlled sources.